Preliminary Results of Speleothem Dating from Tabon Cave, Palawan, Philippines: Moisture increase at the Last Glacial Maximum

Helen Lewis¹, Kathleen Johnson², and Wilfredo Ronquillo³

Abstract

Preliminary study of a thick speleothem layer at Tabon Cave, Palawan, demonstrates the potential such layers hold for dating and for interpretation of local and regional climatic variations during archaeological periods. A layer of gypsum speleothem, previously suggested to be travertine, has produced uranium series dates generally correlating with bracketing radiocarbon dates on charcoal, confirming an increase in moisture around the time of the Last Glacial Maximum. Dating and study of additional speleothems in Tabon and other caves in Island Southeast Asia is recommended as an approach with great potential for archaeological studies and for reconstructing regional climate history in the Pleistocene and Holocene.

Introduction & Background

Tabon Cave (Philippines National Museum site code IV-200-T) is one of over 200 cave sites located on Lipuun Point, a limestone peninsula forming the northwestern end of Malanut Bay in the Quezon region of central Palawan,

Hukay Volume 12, pp. 35-50

¹ School of Archaeology, University College Dublin, Belfield, Dublin 4, Ireland. helen.lewis@ucd.ie

² Department of Earth System Science, 3206 Croul Hall, University of California, Irvine, Irvine, CA 92697-3100, USA. kathleen.johnson@uci.edu

³ Archaeology Division, National Museum of the Philippines, P. Burgos St., Manila 1101, Philippines. wpronquillo@yahoo.com

Philippines (Figure 1). The site is famous for producing the earliest human remains in the Philippines (Fox 1970), with uranium series (U-series) dates on modern human specimens from c. 16,300-47,000 yr. BP (Détroit et al. 2002; 2004; Dizon 2000; 2003; Dizon et al. 2001); this makes the site regionally important regarding migration into Southeast Asia and beyond, and where and how Pleistocene people lived in the landscape (Barker et al. 2002; 2003; 2007; Bellwood 1997; 2005; Brothwell 1960; Kennedy 1977; O'Connor 2007). Tabon Cave contains Late Palaeolithic occupation deposits, including artefact scatters and evidence for food preparation (burnt animal bones), and Metal Age burial deposits (Fox 1970). The Lipuun Point cave complex as a whole contains additional later Palaeolithic occupation sites, and Neolithic and later cemeteries (Fox 1970), which are broadly similar to those found in other caves in the region (e.g. Fox 1970; B. Harrisson 1967; T. Harrisson 1975). The location is thus also important in other regional archaeological issues include the impact of mid-Holocene sea level rise and environmental change, the beginnings of agriculture (Barker et al. 2002; 2003; Doherty et al. 2000; Spriggs 1989), the dating of and social mechanisms involved in the spread of 'Austronesian' cultures (Bellwood 1997; 2005; Blust 1976; Kayser et al. 2000; Meacham 1988; 1995; Terrell 2004; Tsang 1995), and the Nusantao Maritime Trade and Communication network (Solheim 1988; 2006). In this paper we briefly discuss another important aspect of these cave sites: the palaeoenvironmental record held in speleothem deposits that can inform on local, regional and potentially even global changes in climate during the Pleistocene and Holocene.

Current models of prehistoric occupation of the Tabon caves and their landscape generally fit with Anderson's (1997) understanding of cave sites in Southeast Asia. Early cave occupation of a sporadic or temporary nature by modern humans seems indicated up into the early Holocene. In the earlier Holocene several sites show more intensive or frequent occupation, local people appear to have been strongly focused on land-based, riverine and estuarine resources, and in many cases the sea is known to have been many kilometers away from the cave sites (Anderson 1997; Barker *et al.* 2007; Lewis *et al.* in press; Reynolds 1993). Although Tabon Cave is just a couple of minutes' walk from the sea today, the lack of marine shells from early cultural deposits in this cave is taken to support the idea that there was a substantial land shelf around the time of the Last Glacial Maximum (LGM – c. 21,000-19,000 yr. BP, after Bowen *et al.* 2002; Yokoyama *et al.* 2000), when estimates place global sea levels at 116 metres below present or possibly lower (Fairbanks 1989; Lambeck *et al.* 2002). Fox (1970) suggests that no 'habitation' deposits at Tabon Cave

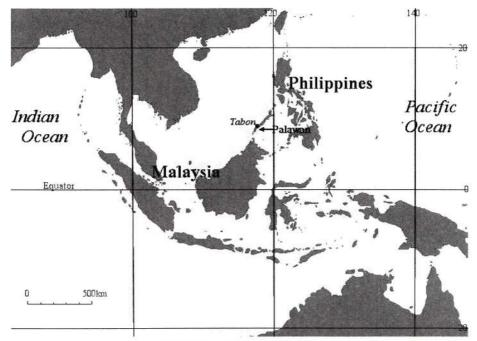


Figure 1. Location of Tabon Cave

post-date c. 8000-9000 yr. BP (all later remains are Early Metal Age cemetery deposits, c. 200-500 B.C. - Victor Paz and Wilfredo Ronquillo, 2005, pers. comm.). In the local area the sea appears to have reached 1-3 metres above present level c. 6000-7000 yr. B. P. (Maeda *et al.* 2004; Omura *et al.* 2004). The appearance of marine shells in middens in other caves on Lipuun Point from c. 7,000 yr. BP, and especially in later periods, suggests increasing focus on marine resources in the area in general; the abandonment of Tabon Cave as an occupation site just prior to this time is suggested to be related to sea level rise (Fox 1970).

The dating of materials from Tabon Cave has been an aim of archaeologists for decades, starting from Fox's (1970) radiocarbon-dated charcoal sequence and inferences from sediment build-up, up to the more recent U-series dates on human bones, which have pushed the age range back to c. 47,000 years ago (Détroit *et al.* 2002; 2004; Dizon 2000; 2003). The general stratigraphy of Tabon cave as described through excavations (Dizon *et al.* 2001; Fox 1970; Orogo 2000; 2001) is presented in Table 1; recent work on the

Depth cm below Fox 1970 datum	Layer	Sediment sequence	Archaeology, cave and landscape paleoenvironment sequences	Dating (after Fox unless indicated)
Surface (50-60 cm BD)	Fl, Ol; DA or B, D1-2	Disturbed, compact grifty grey-brown soft sediment (F); sandy loam, dull brown (O)	Disturbed; Early Metal Age jar burials, beads, bronze (P), pots, bird and bat bones, possible food preparation, lithics from c. 20 cm, human bones (D).	Est. 2,200-2,500 years ago
50-80	OII; D2-3	Sandy loam, dull yellow orange (O)		
60-110	FII; DA or B; D3-4	Soft, fine light grey to dark grey deposit	Deer becomes extinct Sea level est. 3 m above present	Est. c. 4,000 years ago Est. 6,000-7,000 years ago
50-75	FIII; DB, D3-4; OIII or IV	Soft, fine grey brown to brown deposit (F); clay loam, dull yellow orange (O)	Fill; DB, D3-4; Oill or IV Soft, fine grey brown to brown deposit (F); Upper Palaeolithir Flake assemblage I-A (surface to c. 25 cm Est. 8,500-9,500 years ago or younger clay loam, dull yellow orange (O)	Est. 8,500-9,500 years ago or younger
			Upper Palaeolithic flake assemblage 1-8 (20-70 cm depth below surface), brief frequentation'; land shelf, sea level est. 30 m below present (F)	C-14 9,250+/-250 years BP (charcoal)
50-70	F(1)	Hard, gritty brown deposit (F)	Upper Palaeolithic flake assemblage II, bones, human and Est. 10-20,000 years ago animal teeth, charcoal, frequent chert debilage; 'long' bable habitation area 'with unclear straigraphy. 'Tabon Man' bones Dizon <i>et al.</i> 16,509-12,000 years BP in disturbed area, either FA II or III (F). U-series dates put (U-series, frontal bone) 'Tabon Man' frontal into FA II (D)	Est. 10-20,000 years ago Dizon et al. 16,500+/2,000 years BP (U-series, frontal bone)
110-150	F (II); D5, DC; O7IV	Soft, fine light brown deposit (F); clay loam, duil yellow orange (O)		C-14 > 21,000 years BP (charcoal from base)

Table 1. Overview of the published Tabon Cave sequence (after Lewis 2007). Sediments are oriented on a gradient, and layer numbers arise from four main excavation sequences: FI-VII and F(I-III) (Fox 1970 = F), DA-F and D1-12 (Dizon et al. 2001 = D) and OI-XI (Orogo 2000 and 2001 = O). Equivalencies are approximate ٦ Т

Depth cm below Fox 1970 datum	Layer	Sediment sequence	Archaeology, cave and landscape paleoenvironment sequences	Dating (after Fox unless indicated)
110-150	OV; DD	Speleothem deposit (interpreted as 'travertine' by Fox) and stalagmites	Possible pluvial period, or wet cave conditions (F)	
110-135	FIV; DE, D6; OVII	Soft, fine ivory or grey-ivory deposit (F)		
140-170	FV, F(III); DF, D7; O?VIII	FV, F(III); DF, D7, O?VIII Dark red-brown grifty deposit, red pan base; consolidated or soft, fine flesh deposit (F); light redaish brown sandy loam (O)	Upper Palaeolithic flake assemblage III, extensive habitation, C-14 > 22,000 years BP (2 dates); minual bones, charcoal, frequent human remains (F). A maddible forom another human specimen found by Fox was Dizon (2003) 31,000 +/-6,000 years BP dated to 31,000 years D	C-14 >22,000 years BP (2 dates); C-14 >22,000 years BP (charcoal); Dizon (2003) 31,000 +/-5,000 years BP (U-series, jaw)
150-190	FVI, D8; O?VIII	Soft to hard brown to red-brown deposit (F); light reddish brown sandy loam (O)	Soft to hard brown to red-brown deposit (F); Upper Palaeolithic flake assemblage IV (c. 170 cm below light reddish brown sandy loam (O) datum) (F)	C-14 30,500+/-1,100 years BP (charcoal); Dizon (2003) 47,000+/-11,000 years BP (U-series, tibia)
160-250	FVII	Hard dark brown to soft black deposit (F)	Upper Palaeolithic flake assemblage V (F)	Age-depth equation est. 45,000- 50,000 years ago
200 cm	D9-12; OIX-XI	IX brown loamy sand: X week red loamy sand; XI pinkish grey loamy sand (O)	Fax probe – 'sterile'	

Table 1. (cont.)

site (Jago-on *et al.* 2007) is expected to produce a revision of this outline, but this will not affect the part of the sequence discussed here. Fox (1970) identified five chert flake assemblages, which, although occurring in limited horizontal space in the cave, were suggested to make up a sequence based on context and depth of occurrence, ranging from >30,000 yr. BP to c. 8500 yr. BP backed by six radiocarbon dates.

Of particular interest for this paper is a thick speleothem layer, thought originally to be travertine, which separates later and earlier soft sediments and archaeological assemblages. Fox (1970) dated charcoal on top of this deposit to >21,000 yr. BP maximum age, and charcoal underneath it to c. 23,000 yr. BP The speleothem layer appears to cover the entire cave floor area, lying directly in between Fox's earlier culture layers ('6'-'7', pre-22,000 yr. BP) and cultural deposit 'C' (c. 21-10,000 yr. BP) (Dizon *et al.* 2001; Fox 1970). The main issues surrounding this layer are its chemical nature, its date (i.e. whether or not it formed as a speleothem at the time period discussed, or later on as an authigenic formation within soft sediments), and its possible relationship to a phase of local or regional wetness around the time of the LGM, as proposed by Fox (1970). This potential relationship has also been attributed to increased incidence of rockfall activity elsewhere in archaeological Southeast Asian caves (e.g. Anderson 1997), but in no case have the deposits in question seen further study or absolute dating.

Sampling from Tabon in 2006

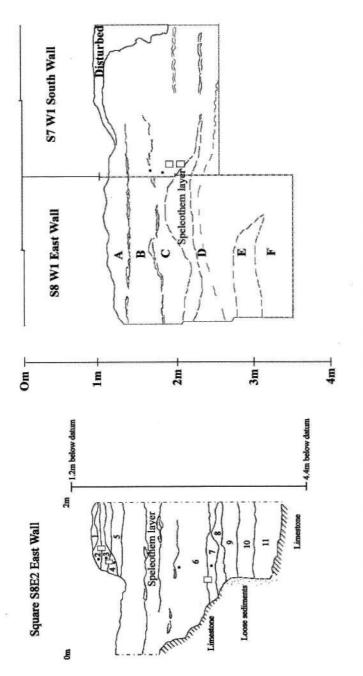
The work discussed here carries on from the study of five soil micromorphology block samples described from cultural deposits at Tabon Cave (Lewis 2003; 2005; 2007). Questions raised through that study of particular cultural sediments (Lewis 2007) led to new sampling for dating of deposits through U-series and optical stimulated luminescence (OSL) methods, and for granulometric and mineralogical assessment (Table 2; Figure 2). Final results for all of these studies remain forthcoming, and will be the subject of future papers, but the preliminary findings of the U-series test study of the Tabon Cave 'travertine' already demonstrate the importance of further research in this area.

Sampling for U-series dating was undertaken from the thick, hard greyish-white layer recorded by Fox and later authors as 'travertine' (Figure 2), discussed above. The upper part of this deposit is hard, layered speleothem, while the lower part is soft loose silt; in thin section the lower part of the layer was seen to comprise mainly unidentified authigenic mineral crystals, micrite and guano (Lewis 2007). Only the upper hard layers were sampled for Useries study, with a block (TBG1) collected from an exposed section. The aim of studying this sample was to check the radiocarbon dates, and study the origin and significance of this deposit for local and regional climatic conditions. Sample TBG1 was U-series dated at the University of Oxford Earth Sciences Department (Johnson and Lewis, in prep.).

Uranium series dating methods and application

Understanding the precise timing of speleothem growth is essential to their use in constraining the ages of archaeological deposits, in addition to their use as palaeoclimate archives. U-series dating is the dominant dating technique applied to calcite speleothems (Richards and Dorale 2003), and is based on the chemical fractionation of the parent U isotopes (238 U, 235 U, 234 U) from their long-lived daughters (231 Pa, 230 Th) in natural waters due to the high solubility of U (as UO₂⁺) and the insolubility of Th (thorium) and Pa (protactinium). Calcite speleothems, which are precipitated from natural groundwaters, typically form with relatively high U concentrations (ppb to ppm range) and very little Th or Pa. Thus, by precisely measuring the ingrowth of radiogenic Th or Pa, through mass spectrometer measurements, the ages of speleothem formation can be calculated.

However, examination of the speleothem sample from Tabon Cave showed it to be composed mainly of gypsum, not calcium carbonate. This means that the layer should no longer be referred to as 'travertine', and has implications for dating. The sample was initially determined not to be calcite because the drilled U-Th samples did not dissolve in 7.5N HNO₂. We therefore tested a powdered aliquot of the speleothem in the Oxford SEM, which revealed the major elemental composition to be Ca, S, and O, consistent with gypsum (CaSO, •2H₂O). In principal, the same technique used for calcite speleothems can be applied to gypsum deposits, though efforts have previously been hampered by low U concentrations, the difficult dissolution of gypsum, and open-system behavior. To test this method on the gypsum deposit from Tabon Cave, we drilled four approximately 200 milligram solid wedges (U-Th1-4) from the sample using the 'moat and spall' technique (Figure 3). U/Th samples were dissolved in 7.5N HNO₃ with ~500 millilitres of concentrated HCl added, spiked with ²²⁹Th-²³⁶U, dried down, redissolved in concentrated HNO₃, centrifuged to remove a small amount of remaining solids, dried down again, and brought back up in 7.5 N HNO3. U and Th were then purified using ion exchange chemistry and analysed by multi-collector ICP-MS at the University of Oxford following techniques modified from Robinson and colleagues (2002).





	OSL (J-L Schwenniger)	Granulometry	Mineralogy (S. Mentzer)	Other information	
Tabon 06/1	OSL #1 & Moisture 1	Gran #1 Subsample #1 Layer 2 (b		Layer 2 (brown guano)	
Tabon 06/2	OSL #2 & Moisture 2	Gran #2	Subsample #2	Layer 3 (red guano) SMM 2/1-2	
Tabon 06/3	OSL #3 & Moisture 3	Gran #3	Subsample #3	Red guano with white lumps (Layer 4?) SMM 2/1-2	
Tabon 06/4	OSL #4 & Moisture 4	Gran #4	Subsample #4	Layer 6 (under speleothem layer)	
Tabon 06/5	OSL ₽5 & Moisture 5	Gran #5	Subsample #5	Layer 7	
Tabon 06/6	OSL #6 & Moisture 6	Gran #6	Subsample #6	Layer B/C1 (dark reddish-brown guano)	
Tabon 06/7	OSL #7 & Moisture 7	Gran #7	Subsample #7	Layer C1/C2 (light orange brown guano)	
Tabon 06 – entrance	n/a	n/a	n/a	1 small block, sand on cave NE entrance wall (facing SW)	
Tabon 06 – modern beach sand	n/a	Gran #8	Subsample #8	n/a	
Tabon 06 - 'travertine'	n/a	n/a	n/a	1 large lump (TBG1) to K. Johnson	

Table 2. Samples from Tabon Cave 2006 (P-XIII-T)

Results of U-Th dating

Preliminary results on samples U-Th1 and U-Th2, both taken from the top layer of TBG1 (Figure 3), give ages of 20.2±0.8 kyr and 19.5±0.8 kyr respectively (Table 3). These ages agree well with previous ¹⁴C ages obtained from charcoal samples that bracket the gypsum deposit (Fox 1970). This suggests that the Tabon Cave gypsum deposit can be successfully dated with U-series methods and that this method could be further utilised to constrain the timing of human activity on the site and in the wider region, as well as to date potential palaeoclimate proxy records contained within the deposits. It is possible that some U-Th fractionation occurred during the chemical separation, but this is not thought to be significant given the excellent agreement with the radiocarbon ages. To avoid this possibility, future work will involve development of methods utilising total sample dissolution for U-Th dating of gypsums, and ²³¹Pa/²³⁵U dating as a means to check for opensystem behavior. The detrital ²³²Th component of the other two samples (U-Th3 and U-Th4) is high, meaning that usable ages are unlikely to be




Figure 3. Section of the speleothem layer sample, TBG1, showing U/Th sample locations

forthcoming from them; however, we are awaiting results on these and the details of all will be reported separately (Johnson and Lewis, in prep.).

The confirmed deposition of the speleothem floor deposit around the time of the LGM indicates a significant hydrological change, which could be related to climatic changes at this time. Large gypsum deposits are relatively rare features of carbonate caves, and are largely thought to result from the circulation of sulfate rich water (Galdenzi and Maruoka 2003). The deposition of this deposit may reflect a regional increase in the water table level, possibly due to climatic or tectonic changes. It is not possible to determine the origin of this deposit, however, without further study. Further field and geochemical study is needed to evaluate the exact mechanism of gypsum formation, which could have important implications for regional climate, hydrology, and speleologenesis. To account for gypsum precipitation, we must determine both the source of sulfate ions and the mechanism(s) for gypsum deposition. Given the close association of the gypsum deposit with guano in Tabon Cave, a likely source of sulfate is leaching of bat guano. In particular, sulfuric acid is thought to form in bat guano deposits through the action of sulfur oxidising bacteria (Hill and Forti 1997). Without further geological and S isotope investigation, however, we cannot rule out other potential sulfate sources, including sulfide oxidation (e.g., pyrite in the bedrock), sulfate bedrock (interbedded gypsum, for example), and hydrocarbon-derived hydrogen sulfide. In any case, a relatively wet cave floor is necessary to allow for gypsum deposition through a variety of mechanisms. Dating similar deposits in other caves in the region and studying their sulfur isotope composition could provide useful clues about their formation mechanism and hydrologic conditions before and during the LGM in this region.provide useful clues about their formation mechanism and hydrologic conditions before and during the LGM in this region.

Sample	²³⁸ U conc. (ppm)	²³² Th conc. (ppb)	8 ²¹⁴ U•	(²³⁰ Th/ ²³² Th) ^b	(²³⁰ Th/ ²³⁸ U) ^b	Age (raw)' (ka)	Age (corr.) ^d (ka)
U-Th1	0.0546 ± 0.0001	0.089 ± 0.003	9.0 ± 18.0	246.7 ± 12.4	0.1715 ± 0.0055	20.2 ± 0.8	20.2 ± 0.8
U-Th2	0.0489 ± 0.0001	0.064 ± 0.004	40.8 ± 18.0	280.3 ± 18.2	0.1711 ± 0.0057	19.5 ± 0.8	19.4 ± 0.8

Table 3. U and Th concentrations and isotope ratios with calculated U-Th ages All errors are 26. ${}^{a}\ddot{a}^{234}U = [({}^{234}U/{}^{238}U)-1]*1000$ where $({}^{234}U/{}^{238}U)$ is the measured activity ratio. ${}^{b}Round$ brackets denote activity ratios. ${}^{c}Ages$ are calculated using half lives from Cheng et al. (2000) and IsopLoT software. Uncertainties incorporate mass spectrometric uncertainty, weighing uncertainty, and spike uncertainty. ${}^{d}Raw$ ages are corrected for initial 230 Th content using the measured 232 Th content and assuming the detritus has $({}^{232}U/{}^{238}U) = 1.210 \pm 0.605$, 200 Th/ ${}^{238}U=1\pm0.1$, and $({}^{234}U/{}^{238}U)=1\pm0.1$

Conclusions

While the study of the sediments at Tabon is far from complete, the preliminary results of the analysis of the thick gypsum speleothem layer are significant in supporting the radiocarbon sequence obtained by Fox (1970). Assuming the age of the gypsum decreases from bottom to top, gypsum deposition ended sometime after 19.5-20.2 kyr. Thus far, no U-Th ages constrain the timing of the onset of gypsum deposition, however ¹⁴C data from Fox (1970) suggest that it began no earlier than c. 23,000 yr. BP The excellent agreement between U-series dates of the gypsum and ¹⁴C dates of the bracketing charcoal confirm that the gypsum deposition and the surrounding deposits formed by vertical accretion according to the Law of Superposition and that the speleothem was not somehow formed authigenically within a pre-existing sedimentary sequence.

Speleothems of various sorts are widespread in Southeast Asian caves, and are often found within, between and growing around archaeological

deposits. Further U-series dating of gypsum and calcite speleothems could significantly improve the chronology of archaeological deposits in this region. In addition, speleothems are widely used for palaeoclimate reconstruction, because their chemistry is controlled by climatic conditions at the time of formation (Fairchild *et al.* 2006). Precise records of climate change could, therefore, be obtained and directly related to records of human occupation and to other palaeoenvironmental sequences (e.g. Bird *et al.* 2005; 2007) at these sites. The development of this type of palaeoclimate data on a regional scale will help answer questions about the role of the tropics in global climate and the complex relationships between El Niño, the intertropical convergence zone, and the Australasian monsoon.

Acknowledgments

Funding for this work was provided by the British Academy CSEAS. We are grateful to Victor Paz, the Archaeological Studies Program UP Diliman, Corazon Alvina and Eusebio Dizon (National Museum of the Philippines) for supporting and facilitating this research. Thanks to the Quezon outpost of the National Museum, Amang Fernandez and Roger Galon, who acted as guides and assistants, and to a particularly helpful and experienced field crew: Victor Paz, Jonathan Kress, Lindsay Lloyd-Smith, and Jack Medrana. We are also grateful to Jean-Luc Schwenniger (University of Oxford RLAHA), Susan Mentzer (University of Arizona), Charly French and Julie Boreham (University of Cambridge McBurney Geoarchaeology Laboratory), and to Gideon Henderson, Andrew Mason and Alex Thomas for assistance with U-Th dating.

References

- Anderson, D.D. 1997. Cave archaeology in Southeast Asia. Geoarchaeology 12(6):607-638.
- Barker, G., H. Barton, P. Beavitt, M. Bird, C. Doherty, D. Gilbertson, C. Hunt, J. Krigbaum, H. Lewis, J. Manser, S. McLaren, V. Paz, P. Piper, B. Pyatt, R. Rabett, T. Reynolds, J. Rose, G. Rushworth and M. Stephens. 2002. Prehistoric foragers and farmers in South-east Asia: renewed investigations at Niah Cave, Sarawak. *Proceedings of the Prehistoric Society* 68:147-164.
- Barker, G., H. Barton, M. Bird, F. Cole, P. Daly, A. Dykes, L. Farr, D. Gilbertson, T. Higham, C. Hunt, S. Knight, H. Lewis, L. Lloyd-Smith, J. Manser, S. McLaren, F. Menotti, P. Piper, B. Pyatt, R. Rabett, T. Reynolds, J. Shimmin, G. Thompson and M. Trickett 2003. The Niah Cave Project: The fourth (2003) season of fieldwork. *Sarawak Museum Journal* 58(79):45-119.

- Barker, G., H. Barton, M. Bird, P. Daly, I. Datan, A. Dykes, L. Farr, D. Gilbertson, B. Harrisson, C. Hunt, T. Higham, L. Kealhofer, J. Krigbaum, H. Lewis, McLaren, S, V. Paz, A. Pike, P. Piper, B. Pyatt, R. Rabett, T. Reynolds, J. Rose, G. Rushworth, M. Stephens, C. Stringer, J. Thompson and C. Turney. 2007. The 'human revolution' in lowland tropical Southeast Asia: the antiquity and behavior of anatomically modern humans at Niah Cave (Sarawak, Borneo). *Journal of Human Evolution* 52:243-261.
- Bellwood, P. 1997. *Prehistory of the Indo-Malaysian Archipelago*. Revised edition. Honolulu: University of Hawaii.
- Bellwood, P. 2005. The First Farmers. Malden: Blackwell.
- Bird, M.I., I.D. Taylor, and C. Hunt. 2005. Palaeoenvironments of insular Southeast Asia during the Last Glacial Period: a savannah corridor in Sundaland? *Quaternary Science Reviews* 24:2228-2242.
- Bird, M.I., E. Boobyer, C. Bryant, H. Lewis, V. Paz, and W.E. Stephens. 2007. A long record of environmental change from bat guano deposits in Makangit Cave, Palawan, Philippines. *Earth and Environmental Science Transactions of the Royal Society of Edinburgh* 98:59-69.
- Blust, R. 1976. Austronesian culture history: some linguistic inferences and their relationship to the archaeological record. *World Archaeology* 8:19-43.
- Bowen, D.Q., F.M. Phillips, A.M. McCabe, P.C. Knutz, and G.A. Sykes. 2002. New data for the Last Glacial Maximum in Great Britain and Ireland. *Quaternary Science Reviews* 21(1):89-101.
- Brothwell, D. 1960. Upper Pleistocene human skull from Niah Caves, Sarawak. Sarawak Museum Journal 9(15-16):323-50.
- Cheng, H., R. L. Edwards., J. Hoff, C. D. Gallup, D. A. Richards, and Y. Asmerom. 2000. The half-lives of uranium-234 and thorium-230. *Chemical Geology* 169:17-33.
- Détroit, F., E. Dizon, F. Semah, C. Falgueres, S. Hameau, W. Ronquillo, and E. Cabanis. 2002. Notes on the morphology and age of the Tabon Cave fossil Homo sapiens. Current Anthropology 43(4):660-66.
- Détroit, F., E. Dizon, C. Falgueres, S. Hameau, W. Ronquillo, and F. Semah. 2004. Upper Pleistocene *Homo sapiens* from Tabon Cave (Palawan, the Philippines): description and dating of new discoveries. *Human Palaeontology and Prehistory* 3:705-12.
- Dizon, E.Z. 2000. A Brief Report on the Tabon Fossils Research in France. Unpublished manuscript, National Museum of the Philippines.
- Dizon, E.Z. 2003. New direct dating of the human fossils from Tabon Cave, Palawan, Philippines. *Proceedings of the Society of Philippine Archaeologists* 1: 63-67.

- Dizon, E.Z., W. P. Ronquillo, and A. B. Orogo. 2001. Recent field campaigns at Tabon Cave in Lipuun Point, Quezon, Palawan, Philippines. Unpublished manuscript, National Museum of the Philippines.
- Doherty, C., P. Beavitt, and E. Kurui. 2000. Recent observations of rice temper in pottery from Niah and other sites in Sarawak. *Indo-Pacific Prehistory: The Melaka Papers* Volume 4:147-52. Bulletin of the Indo-Pacific Prehistory Association 20.
- Fairbanks, R.G., 1989, A 17,000-year glacio-eustatic sea level record; influence of glacial melting rates on the Younger Dryas event and deep-ocean circulation. *Nature* 342(6250): 637-42.
- Fairchild, I. J., C. L. Smith, A. Baker, L. Fuller, C. Spotl, D. Mattey, and F. McDermott. 2006. Modification and preservation of environmental signals in speleothems. *Earth-Science Reviews* 75:105-53.
- Fox, R.B. 1970. The Tabon Caves. Archaeological Explorations and Excavations on Palawan Island, Philippines. Monograph of the National Museum No. 1. Manila: National Museum of the Philippines.
- Galdenzi, S. and T. Maruoka. 2003. Gypsum deposits in the Frasassi Caves, Central Italy. *Journal of Cave and Karst Studies* 65:111-25.
- Harrisson, B. 1967. A classification of Stone Age burials from Niah Great Cave, Sarawak. Sarawak Museum Journal 15:126-200.
- Harrisson, T. 1975. Early dates for 'seated' burial and burial matting at Niah caves, Sarawak. *Asian Perspectives* 18:161-65.
- Hill, C. and P. Forti. 1997. *Cave minerals of the world*. Huntsville: National Speleological Society.
- Jago-on, S. C., F. Détroit, X. Gallet, M. Arzarello, P. Schmidt, J. Corny, E. Z. Dizon, and F. Sémah. 2007. The Tabon Cave archaeological record. Unpublished poster presentation, HOPsea conference, Muséum National d'Histoire Naturelle, Paris, Dec. 10-12, 2007.
- Johnson, K. R. and H. Lewis. In prep. Widespread gypsum deposition in Tabon Cave, Philippines during the Last Glacial Maximum. *Journal of Cave and Karst Studies*.
- Kayser, M., S. Brauer, G. Weiss, P. A. Underhill, L. Roewer, W. Schiefenhovel, and M. Stoneking. 2000. Melanesian origin of Polynesian Y chromosomes. *Current Biology* 10:1237-46.
- Kennedy, K.A.R. 1977. The deep skull of Niah. Asian Perspectives 20:32-50.
- Lambeck, K., T. M. Esat, and E.-K. Potter. 2002. Links between climate and sealevel for the past three million years. *Nature* 419:199-206.
- Lewis, H. 2003. The potential of soil micromorphology in South East Asian archaeology: preliminary work at Niah Cave, Sarawak, Malaysia and

Ille Cave, Palawan, Philippines. *Hukay. Journal of the University of the Philippines Archaeological Studies Program* 5:60-72.

- Lewis, H. 2005. Thin sections from Tabon Cave, Palawan, Philippines: landscape and occupation history under the microscope. Unpublished manuscript, British Academy Committee for South East Asian Studies and the Evans Fund.
- Lewis, H. 2007. Preliminary soil micromorphology studies of landscape and occupation history at Tabon Cave, Palawan, Philippines. *Geoarchaeology*, 22(7):685-708.
- Lewis, H., V. Paz, M. Lara, H. Barton, P. Piper, J. Ochoa, T. Vitales, A. J. Carlos, L. Neri, V. Hernandez, J. Stevenson, E. C. Robles, R. Padilla, A. Ragragio, W. Solheim II, and W. Ronquillo. In press. Dating and interpreting terminal Pleistocene to mid Holocene cave occupation and an early cremation burial from Palawan, Philippines. *Antiquity*.
- Maeda, Y., F. Siringan, A. Omura, R. Berdin, Y. Hosono, S. Atsumi, and T. Nakamura. 2004. Higher-than-present Holocene mean sea levels in Ilocos, Palawan and Samar, Philippines. *Quaternary International* 115-116:15-26.
- Meacham, W. 1988. On the improbability of Austronesian origins in South China. *Asian Perspectives* 26:89-106.
- Meacham, W. 1995. "Austronesian origins and the peopling of Taiwan," in *Austronesian Studies Relating to Taiwan*. Edited by P. J.-K. Li, C.-H. Tsang, Y.-K. Huang, D.-A. Ho, and C.-Y. Tseng, pp. 227-94. Taipei: Academica Sinica.
- O'Connor, S. 2007. New evidence from East Timor contributes to our understanding of earliest modern human colonisation east of the Sunda shelf. *Antiquity* 81:523-35.
- Omura, A., Y. Maeda, T. Kawana, F. P. Siringan, and R. D. Berdin. 2004. U-series dates of Pleistocene corals and their implications to the paleo-sea levels and the vertical displacement in the Central Philippines. *Quaternary International* 115-16:3-13.
- Orogo, A. B. 2000. Archaeological re-investigation and re-excavation of Tabon Cave, Municipality of Quezon, Palawan Province. Unpublished manuscript, National Museum of the Philippines.
- Orogo, A. B. 2001. Progress report: result of the archaeological re-investigation and re-excavation of Tabon Cave, Municipality of Quezon, Palawan. Unpublished manuscript, National Museum of the Philippines.
- Reynolds, T. E. G. 1993. Problems in the stone age of South-East Asia. *Proceedings* of the Prehistoric Society 59:1-15.
- Richards, D.A. and J.A. Dorale. 2003. "Uranium-series chronology and environmental applications of speleothems," in *Uranium-Series Geochemistry*. Edited by B. Bourdon, G. M. Henderson, C. C. Lundstrom,

and S. P. Turner, pp. 407-460. Reviews in Mineralogy & Geochemistry, Volume 52. Washington D.C.: Mineralogical Society of America.

- Robinson, L. F., G. M. Henderson, and N. C. Slowey. 2002. U-Th dating of marine isotope stage 7 in Bahamas slope sediments. *Earth and Planetary Science Letters* 196:175-187.
- Solheim, W. G. II. 1988. The Nusantao hypothesis: the origin and spread of Austronesian speakers. *Asian Perspectives* 26:77-88.
- Solheim, W. G. II. 2006. Archaeology and Culture in Southeast Asia: Unravelling the Nusantao. Manila: University of the Philippines Press.
- Spriggs, M. 1989. The dating of the Southeast Asian Neolithic an attempt at chronological hygiene and linguistic correlation. *Antiquity* 65:587-613.
- Terrell, J. E. 2004. Introduction: 'Austronesia' and the great Austronesian migration. *World Archaeology* 36(4):586-590.
- Tsang, C.-H. 1995. "New archaeological data from both sides of the Taiwan Straits and their implications for the controversy about Austronesian origins and expansion," in *Austronesian Studies Relating to Taiwan*. Edited by Li, P. J.-K, C.-H. Tsang, Y.-K. Huang, D.-A. Ho, and C.-Y. Tseng, pp. 185-226. Taipei: Academica Sinica.
- Yokoyama, Y., K. Lambeck, P. De Deckker, P. Johnston, and L. K. Fifield. 2000. Timing of the Last Glacial Maximum from observed sea-level minima. *Nature* 406:713-716.